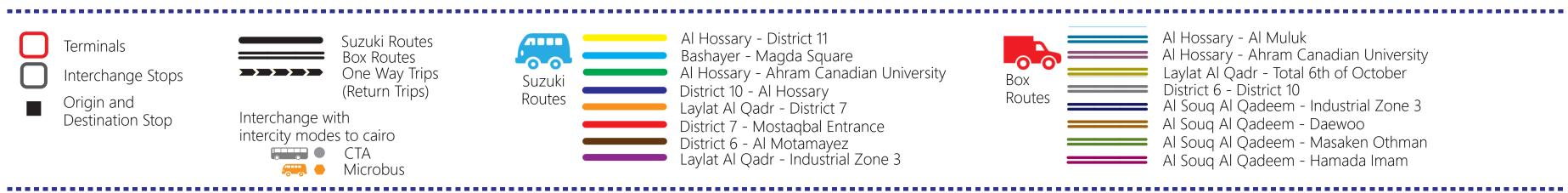
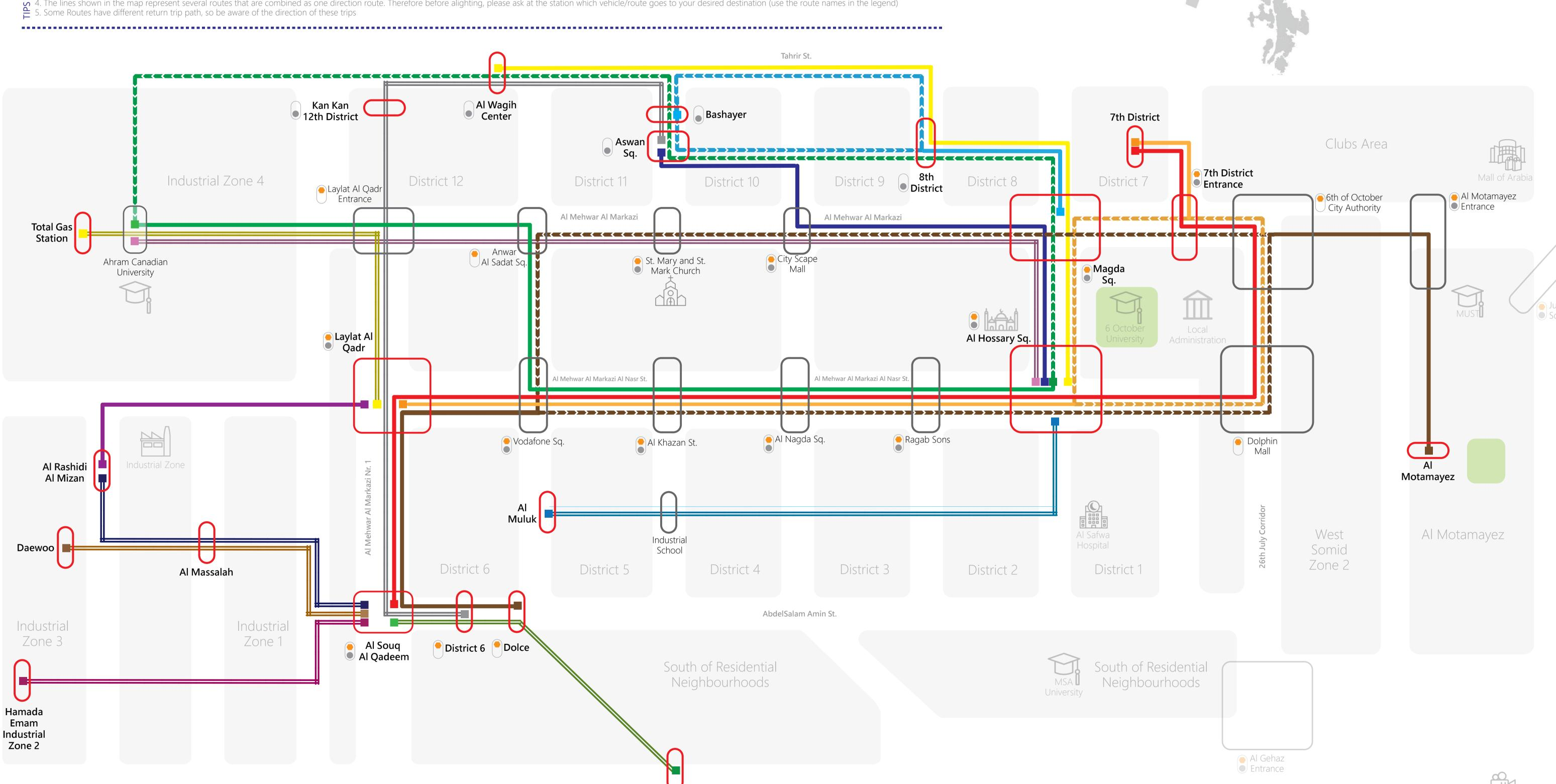
6th of October Transit Map Getting around inside 6th of October



- . The Interchange stops are shown for reference, however you can board, alight or change the transit mode from any place during the ride based on your request to the driver
- 3. It is always better to take the trip from its origin terminal to assure a comfortable free seating place
- 4. The lines shown in the map represent several routes that are combined as one direction route. Therefore before alighting, please ask at the station which vehicle/route goes to your desired destination (use the route names in the legend)



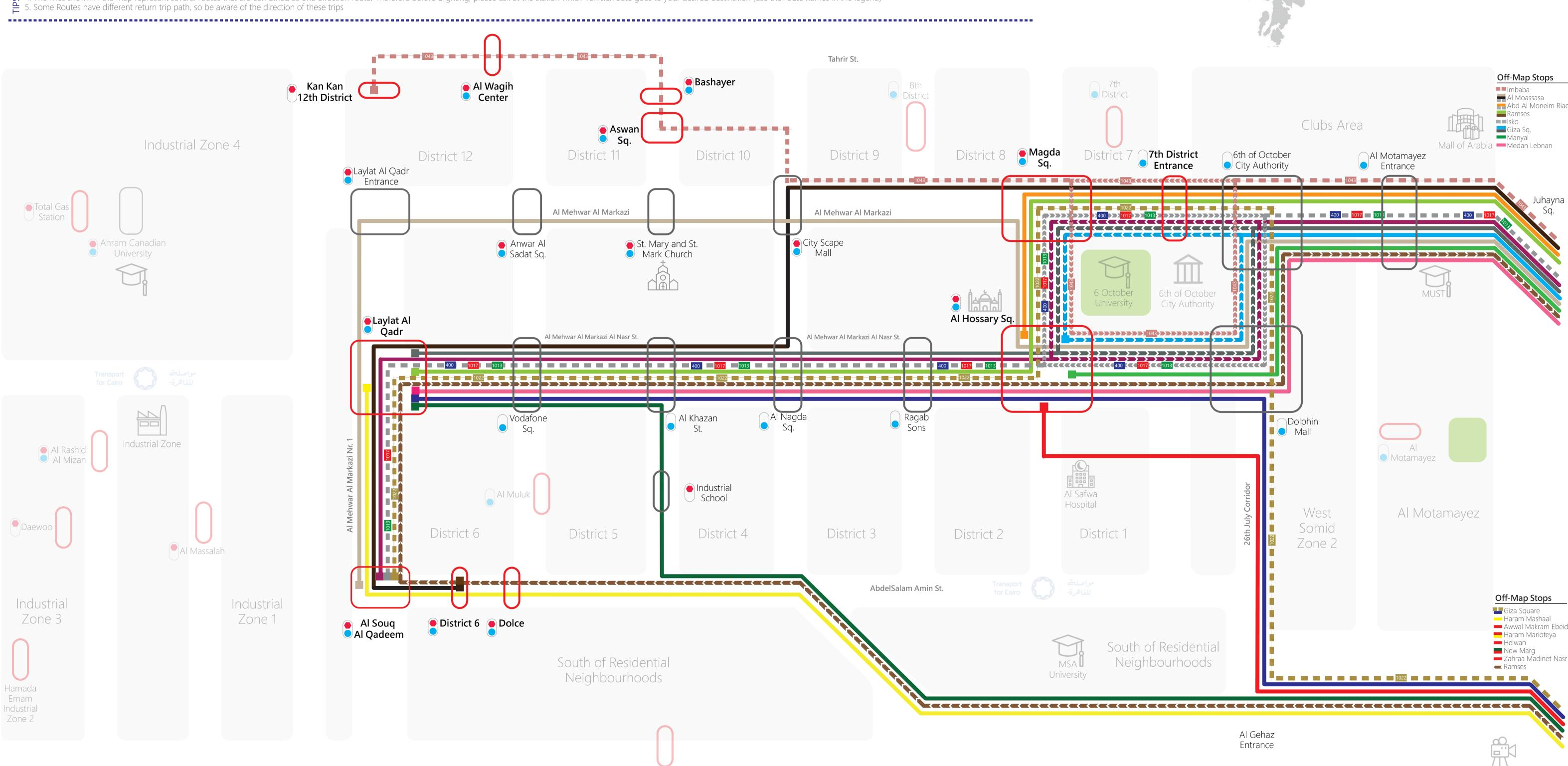
Masaken Othman

Egyptian Media Production City

6th of October Transit Map Getting out of 6th of October



- 1. This Map is not to scale thus the distances in the map differ from reality
- 2. The Interchange stops are shown for reference, however you can board, alight or change the transit mode from any place during the ride based on your request to the driver
- 3. It is always better to take the trip from its origin terminal to assure a comfortable free seating place
- 4. The lines shown in the map represent several routes that are combined as one direction route. Therefore before alighting, please ask at the station which vehicle/route goes to your desired destination (use the route names in the legend)



Masaken

Othman







Egyptian Media Production City